


# MAYNOOTH AND ENVIRONS JOINT LOCAL AREA PLAN 2025 - 2031

Surface Water Management Strategy



Document status					
Version	Purpose of document	Authored by	Reviewed by	Approved by	Review date
D01	Draft	AT	TC	TC	20/02/2024
F01	Final	AT	ТС	тс	19/04/2024

Approval for issue	
тс	19 April 2024

© Copyright R P S Group Limited. All rights reserved.

The report has been prepared for the exclusive use of our client and unless otherwise agreed in writing by R P S Group Limited no other party may use, make use of or rely on the contents of this report.

The report has been compiled using the resources agreed with the client and in accordance with the scope of work agreed with the client. No liability is accepted by R P S Group Limited for any use of this report, other than the purpose for which it was prepared.

R P S Group Limited accepts no responsibility for any documents or information supplied to R P S Group Limited by others and no legal liability arising from the use by others of opinions or data contained in this report. It is expressly stated that no independent verification of any documents or information supplied by others has been made.

R P S Group Limited has used reasonable skill, care and diligence in compiling this report and no warranty is provided as to the report's accuracy.

No part of this report may be copied or reproduced, by any means, without the written permission of R P S Group Limited.

Prepared by:

RPS

**Prepared for:** 

**Kildare County Council** 

Dublin | Cork | Galway | Sligo | Kilkenny rpsgroup.com



RPS Group Limited, registered in Ireland No. 91911 RPS Consulting Engineers Limited, registered in Ireland No. 161581 RPS Engineering Services Limited, registered in Ireland No. 99795 The Registered office of each of the above companies is West Pier Business Campus, Dun Laoghaire, Co. Dublin, A96 N6T7

# Contents

1	INTR	ODUCTION	1
	1.1	Background	1
	1.2	Objectives of the Surface Water Study	1
	1.3	Key Constraints and Opportunities	1
	1.4	Scope of this Report	2
	1.5	Study Area	2
2	METH	HODOLOGY	3
-	2.1	Data Collection	
	2.2	Data Gap Analysis	-
	2.3	Conceptual Approach	
-			
3			
	3.1	Fluvial Flooding	
	3.2	Groundwater Flooding	
	3.3	Pluvial Flooding	9
4	ΝΑΤΙ	JRAL DRAINAGE	10
	4.1	Overview	10
	4.2	Receiving Surface Water Bodies	10
	4.3	Topography	11
	4.4	Soil Hydrology	12
5	EXIG.		12
5	5.1	Surface Water Network	
	5.2	Foul Drainage Network	
	5.3	Drainage Summary	
6		IIFICANT INFRASTRUCTURE DEVELOPMENTS	
	6.1	DART+ West	
	6.2	Maynooth Eastern Ring Road	17
7	SURF	FACE WATER MANAGEMENT PROPOSALS	18
	7.1	Catchment Delineation Review	18
	7.2	Catchment A and B	19
		7.2.1 Development Zoning	19
		7.2.2 Proposed Drainage Strategy	19
	7.3	Catchment C	20
		7.3.1 Development Zoning	20
		7.3.2 Proposed Drainage Strategy	20
	7.4	Catchment D and E	
		7.4.1 Development Zoning	21
		7.4.2 Proposed Drainage Strategy	
	7.5	Catchment F and G	
		7.5.1 Development Zoning	
		7.5.2 Proposed Drainage Strategy	
	7.6	Catchment H and I	
		7.6.1 Development Zoning	
		7.6.2 Proposed Drainage Strategy	26
	7.7	Catchment J and M	
	7.7	7.7.1 Development Zoning	27
		7.7.1       Development Zoning	27 28
	7.7 7.8	7.7.1       Development Zoning	27 28 29
		7.7.1       Development Zoning	27 28 29 29

	7.9	Catchment N, O and R	31
		7.9.1 Development Zoning	31
		7.9.2 Proposed Drainage Strategy	32
	7.10	Catchment P and Q	
		7.10.1 Development Zoning	
		7.10.2 Proposed Drainage Strategy	
	7.11	Catchment S	
		7.11.1 Development Zoning	35
		7.11.2 Proposed Drainage Strategy	
8	CON	ICLUSIONS	
	8.1	Conclusions	
	8.2	Recommendations	

#### **Tables**

Table 2-1 Datasets and Reports Used to Help Define the Surface Water Drainage Catchments	3
Table 3-1 Historical Flooding in Maynooth	7
Table 5-1: Suspected Areas of Surface Water Contributing to Foul Sewer Network	14

# **Figures**

Figure 1-1 Maynooth Surface Water Management Strategy Study Area	2
Figure 2-1: Consolidated Surface Water Drainage Network Dataset	4
Figure 2-2: SuDS Management Train	5
Figure 3-1 Fluvial Flood Events in Maynooth	6
Figure 3-2 Historic Groundwater Flooding in Maynooth	8
Figure 3-3 GSI Winter 2015/2016 Surface Water Flooding and SAR Seasonal Flood Maps for	
Maynooth	9
Figure 4-1 Watercourses Present in the Study Area	10
Figure 4-2: Study Area Topography	11
Figure 4-3 Soils Hydrology in the Study Area	12
Figure 5-1 Maynooth Surface Water Drainage Network	13
Figure 5-2: Maynooth Foul Sewer Network	14
Figure 6-1 Proposed Compensatory Storage Area - Jacksons Bridge	16
Figure 6-2 Maynooth Eastern Ring Road (MERR) Alignment	17
Figure 7-1 Overview of Delineated Catchment for Maynooth SURFACE Water Management Strategy	18
Figure 7-2: Catchment A and B Assessment	19
Figure 7-3: Catchment C Assessment	
Figure 7-4: Catchment D and E Assessment	
Figure 7-5: Catchment F and G Assessment	23
Figure 7-6: Catchment H and I Assessment	
Figure 7-7: Catchment J and M Assessment	27
Figure 7-8: Catchment K and L Assessment	
Figure 7-9: Catchment N, O and R Assessment	31
Figure 7-10: Catchment P and Q Assessment	33
Figure 7-11: Catchment S Assessment	35

# 1 INTRODUCTION

#### 1.1 Background

RPS was commissioned by Kildare County Council (KCC) to complete a Surface Water Management Strategy (SWMS) for the town of Maynooth and the area covered by the Draft Joint Local Area Plan, including lands zoned by Meath County Council in the Maynooth Environs (Moygaddy, County Meath).

The overall objective of the study is:

"To prepare a Maynooth Surface Water Drainage Strategy for both existing and new development areas within the town to provide for a municipal-level, multi-site nature-based solution(s) to surface water management in the town over the life of the Joint Local Area Plan and beyond."

The existing surface water drainage system in Maynooth is as follows:

- 1. Surface Water collected by surface water drainage network. The area is served by Lower Liffey Valley Regional Sewerage Scheme which discharges into the Rye Water River.
- 2. Surface water drainage network present on the M4 Motorway which discharges to the Lyreen River and its tributary Meadowbrook Stream.

## 1.2 Objectives of the Surface Water Study

The scope of the Maynooth SWMS will aim to identify a sustainable surface water management strategy with the following key aims:

- To designate areas where surface water can be managed.
- For Kildare County Council and Meath County Council to be in overall control of the situation.
- To identify opportunities to build-in extra capacity.
- To take account of the surface water drainage management system being proposed as part of the Maynooth Eastern Ring Road (MERR).
- To prioritise nature-based solutions (NBS).
- To consider the amenity potential for any solution of scale (i.e., open space / parkland / linear and riparian access).
- To ensure that development along urban watercourses must comply with the Inland Fisheries Ireland Guidance '*Planning for Watercourses in the Urban Environment*' (2020), including the maintenance of a minimum riparian setback zones.

## **1.3 Key Constraints and Opportunities**

Some key constraints and opportunities that shall be considered during the SWMS are as following:

- The Rye Water Valley / Carton Special Area of Conservation (SAC).
- Existing key infrastructure including the M4 Motorway, Dublin-Sligo railway line and Royal Canal
- Proposed Eastern Ring Road
- DART+ West rail project
- Outdated Surface Water Drainage Network Records
- Engagement with Uisce Éireann and Surface Water Separation strategy

### 1.4 Scope of this Report

The scope of this report includes:

- 1. Identification of surface water assets / GIS layers / combined systems mapping of existing infrastructure.
- 2. Identification of permitted developments and their surface water arrangements.
- 3. Assessment of the capacity of permitted developments and undeveloped zoned land within the town.
- 4. To inform the preparation of the new Draft Joint Local Area Plan.
- 5. Identification of areas and modes / types of surface water management.

# 1.5 Study Area

The study area includes Maynooth Town (County Kildare) and the Maynooth Environs (Moygaddy, County Meath) as shown in **Figure 1-1**. Maynooth is a town in north County Kildare targeted for significant growth in the coming years. It is approximately 25 km west from Dublin City Centre and situated north of the M4 Motorway. The Dublin-Sligo railway line and the Royal Canal pass through the centre of Maynooth.

Several watercourses flow through and around the town including the Lyreen River, Meadowbrook Stream and the Rye Water River. Downstream of the town the Rye Water River is classified as a Special Area of Conservation (SAC).

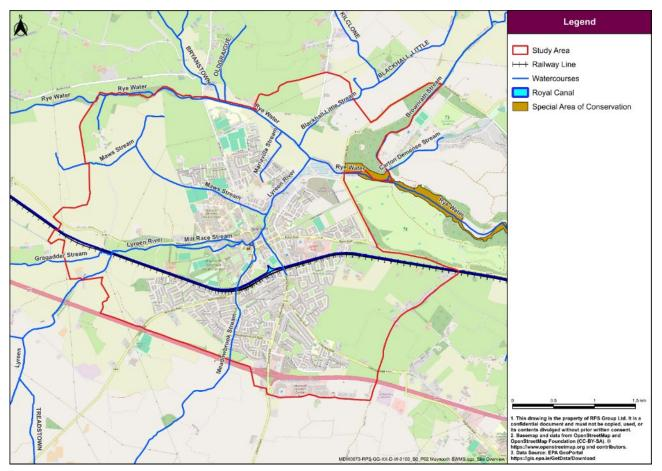


Figure 1-1 Maynooth Surface Water Management Strategy Study Area

# 2 METHODOLOGY

Current surface water drainage records and available datasets exist for approximately 50% of Maynooth town. As such, the foundation of the Surface Water Management Strategy was to consolidate existing drainage data sources and produce an updated dataset of surface water infrastructure.

# 2.1 Data Collection

Data and information were gathered to assist in defining the surface water drainage catchments. Table 2-1 below shows the primary datasets and reports used in the study.

Dataset	Ownership	Source
Watercourse Network	Environmental Protection Agency (EPA)	EPA Geoportal https://gis.epa.ie/GetData/Download
Historic Flood Data	OPW	Flood Maps Portal Flood Maps - Floodinfo.ie
2m DTM Raster of Study Area	GSI	Open Topographic Data Viewer https://dcenr.maps.arcgis.com/apps/webappviewer/index .html?id=b7c4b0e763964070ad69bf8c1572c9f5
Permitted developments and surface water arrangements	KCC	KCC Planning and Strategic Development Department http://webgeo.kildarecoco.ie/planningenquiry
Permitted developments and surface water arrangements	ABP	An Bord Pleanála Map Search   An Bord Pleanála (pleanala.ie)
Surface Water Drainage Network Shapefile	KCC	Kildare County Council
Irish Water DAP Model, Stage 2 and Stage 3 Reports	Uisce Éireann	Uisce Éireann
Groundwater and Surface Water Flood Data	GSI	GSI Geoportal <u>Geological Survey Ireland Spatial</u> <u>Resources (arcgis.com)</u>
Soil Hydrology Map	EPA	EPA Geoportal https://gis.epa.ie/GetData/Download

Table 2-1 Datasets and Reports Used to Help Define the Surface Water Drainage Catchments.

# 2.2 Data Gap Analysis

The Surface Water (SW) Drainage Network Shapefile received from KCC covered about 50% of existing developed areas of Maynooth. There was significant overlap with the Irish Water DAP Model SW Drainage Network shapefile, however this also provided coverage for few additional areas. Significant areas of Maynooth were not captured in either dataset, requiring extensive review of surface water arrangements included in planning documentation held on the KCC and An Bord Pleanála online portals.

Where possible, surface water drainage drawings extracted from various planning applications were compiled together with the existing drainage datasets to produce a more complete surface water drainage network record for Maynooth. Figure 2-1 illustrates the spatial coverage of each available dataset.

Despite best efforts, considerable uncertainty remains in some areas where conflicting information existed between datasets or where additional information could not be found and data gaps remain.

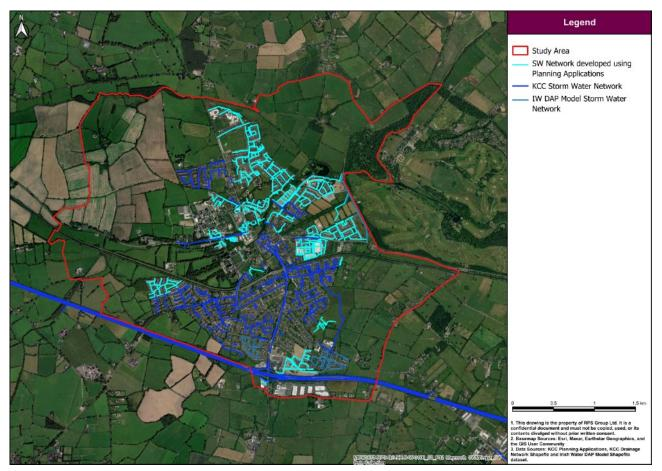


Figure 2-1: Consolidated Surface Water Drainage Network Dataset

# 2.3 Conceptual Approach

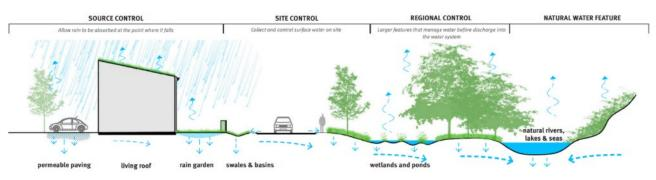
Surface water management in Maynooth should be in accordance with modern sustainable design practice, incorporating SuDS and water-sensitive urban design (WSUD) principles. The use of SuDS and nature-based solutions is required by the County Development Plan.

The following guidance applies:

- Greater Dublin Strategic Drainage Study (DDC, 2005)
- The SuDS Manual C753 (CIRIA, 2015)
- Nature-based Solutions to the Management of Rainwater and Surface Water Runoff in Urban Areas Best Practice Interim Guidance Document (DoHLGH, 2022)
- Sustainable Drainage Systems Guidance Document (KCC, 2024)

In order to promote a holistic, catchment-wide approach to surface water management between neighbouring development sites, the concept of a SuDS 'management train' is used. This means surface water controls are implemented in a hierarchical fashion from the point at which rain lands (source control) up to the extent of a development site (site control) and eventually up to the wider sub-catchment level (regional control).

A level of disposal is designed in at each stage of the management train and the surplus is conveyed to the next stage at an attenuated quantity and improved quality. This allows for connectivity of drainage systems between sites and the creation of green corridors providing habitat and amenity value. The concept is illustrated overleaf in Figure 2-2.



Source: Sustainable Rainwater Management Guidance, CEC 2021

Figure 2-2: SuDS Management Train

Planning for specific areas dedicated to managing surface water at the sub-catchment level is a practical and efficient approach. Maynooth has serval watercourses running through it which serves as the final discharge points for the surface water.

Surface water from agricultural land should be managed by channelling it through open ditches, directing its flow towards designated watercourses. Similarly, in developed areas of Maynooth like its town centre and resident estates, it is essential to employ strategies such as rainwater harvesting to capture surface water at its source. The surface water collected by the surface water drainage network should undergo attenuation processes before being discharged into watercourses. This not only helps in managing water quantity but also contributes to enhancing the quality of surface water intended for release into the river. This approach enhances the preservation of water quality in rivers, particularly important given the presence of the Rye Water Valley / Carton SAC downstream of Maynooth.

Rye Water Valley / Carton Special Area of Conservation (SAC) (site code: 001398) is located to the northeast of the town and is partially within the Maynooth Environs (County Meath). Qualifying interests for the SAC include Petrifying springs with tufa formation (Cratoneurion), a habitat which is listed in Annex 1 of the EU Habitats Directive, in addition to populations of both the narrow-mouthed whorl snail (Vertigo angustior) and Desmoulin's whorl snail (Vertigo moulinsiana) which are listed under Annex 2 of the Directive.

# 3 FLOODING

A desktop study was conducted to review existing sources of flooding including fluvial, pluvial and groundwater mechanisms.

# 3.1 Fluvial Flooding

The main source of flooding in the Maynooth is fluvial. Fluvial flooding within Maynooth occurs primarily from the Rye Water River, Lyreen River and Meadowbrook Stream. **Figure 3-1** presents CFRAM 1% AEP and 0.1% AEP fluvial flood extents in addition to the location of various historic flood events occurred in Maynooth. The most recent flooding event occurred across 21<sup>st</sup> 22<sup>nd</sup> November 2017. Heavy rainfalls occurring on already saturated ground conditions caused substantial flooding on the M4 Motorway. This caused significant disruption to road users, mainly in four areas occurring between Junction 8 Kilcock and Junction 7 Maynooth.

Flooding was attributed to surface water accumulation on floodplain which made its way onto the M4 westbound lanes and continued east towards Maynooth. Due to channel capacity at Maynooth the water was unable to drain off the road causing an accumulation on the road.

Further flooding was caused by surface water accumulation along the M4 Motorway eastbound lanes at Junction 7. Due to the river channels on the Meadowbrook River being at full capacity, discharge from the road drainage system proved difficult.

 Table 3-1 (overleaf) presents the description of additional previous known flood events.

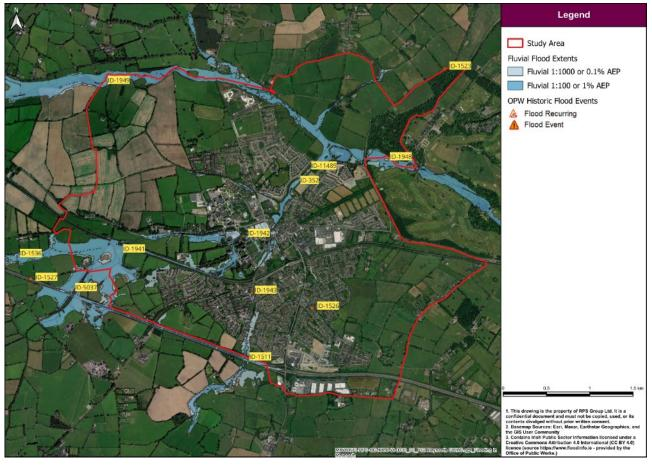


Figure 3-1 Fluvial Flood Events in Maynooth

#### Table 3-1 Historical Flooding in Maynooth

Flood ID	Flood Event	Description
ID-476	Lyreen Maynooth Jackson's Bridge Area Jun 1993	Extreme flooding of farmland upstream and downstream of culvert and passageway near River Lyreen and Royal Canal confluence.
ID-1941	Lyreen Maynooth Canal Culvert Nov 2000	Flooding due to River Lyreen forced the closure of a portion of M4 motorway.
ID-3539	Lyreen Maynooth University Jun 1993	River Lyreen: Flooding of Maynooth College Farm, Flooded River channel in the grounds of Maynooth College.
ID-1942	Lyreen Maynooth College Nov 2000	Flooding in the grounds of Maynooth college due to the overflow of Lyreen river.
ID-1943	Meadowbrook Estate Parson St Maynooth Nov 2000	Meadowbrook Stream caused extreme flooding of Meadowbrook housing estate, sections of road and Parson Streat.
ID-1948	Rye Water Maynooth Carton Nov 2000	The fields in the surroundings of river Rye Water were flooded.
ID-1949	Rye Water Maynooth Kilcock Area Nov 2000	Flooding of farmland in the vicinity of Rye Water River.
ID-1511	Meadowbrook Greenfield M4 Nov 2000	Meadowbrook Stream caused flooding of M4 Motorway and surrounding area.
ID-1523	Dunboyne Maynooth Road, Meath Nov 2002	Approximately 10 m of road was severely flooded, however no residential property was affected.
ID-352	Lyreen Maynooth Nov 2002	High flow in River Lyreen caused overflow in the weir at Fishponds in Maynooth.
ID-1526	Lawrence Avenue Maynooth Nov 2002	Flooded low lying land and roads. Pipes and drain outfall blocked with tree roots but no house flooded.
ID-11489	Lyreen River Maynooth Oct 2011	River Lyreen: The flood event was not significant as compared to previous events.
ID-5037	Lyreen Maynooth M4 Jun 1993	The event caused flooding of M4 motorway and adjacent farmlands

## 3.2 Groundwater Flooding

A review of the GSI Groundwater Flooding Data, as presented in **Figure 3-2**, suggests that some instance of surface water flooding with a likely groundwater component has occurred in an isolated area in the southern part of Maynooth. This area has since been developed likely reducing this risk of flooding recurring. GSI Predictive groundwater flood mapping does not identify any groundwater flood risk within the study area. The risk of groundwater flooding for study area is therefore considered low.



Figure 3-2 Historic Groundwater Flooding in Maynooth

### 3.3 Pluvial Flooding

The GSI winter 2015/2016 surface water flooding data confirms that there have been historic events of surface water flooding both within and adjacent to the study area, as shown in the **Figure 3-3**. Further, GSI SAR Seasonal Flood Maps show mapping of surface water extents for Maynooth between Autumn 2015 and Summer 2021. Most areas affected are located in the agricultural fields to the west and south-west of existing developed areas, and along the adjacent floodplain to the Rye Water River.



Figure 3-3 GSI Winter 2015/2016 Surface Water Flooding and SAR Seasonal Flood Maps for Maynooth

# 4 NATURAL DRAINAGE

## 4.1 Overview

Natural drainage refers to the process by which surface water moves in an area depending on topography and geological features of the area. This section aims to provide information about soils hydrology, topography and receiving water bodies for the study area.

## 4.2 Receiving Surface Water Bodies

The Rye Water River is the main hydrologic pathway through Maynooth, flowing from west to east across the northern part of the study area. It also forms the part of Arterial Drainage Scheme as shown in Figure 4-1. Arterial Drainage Schemes were carried out by Office of Public Works under the Arterial Drainage Act 1945 to improve land for agriculture and to mitigate flooding. The purpose of the schemes was to improve land for agriculture, to ensure that the 3 - year flood was retained in bank this was achieved by lowering water levels during the growing season to reduce waterlogging on the land beside watercourses.

The Lyreen River passes through centre of the town and joins Rye Water River to the north-east of Maynooth. Several smaller streams, namely, Meadowbrook Stream (also known as Taghadoe or Joan Slade), Mill Race, Maws (also referred as Crewhill), and Mariavilla flows through Maynooth.

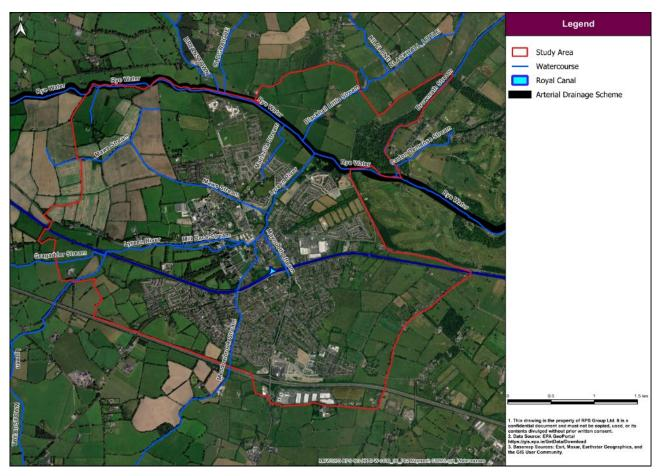


Figure 4-1 Watercourses Present in the Study Area

# 4.3 Topography

The topography of the study area is presented in the **Figure 4-2**. The majority of the lands are seen to slope downwards towards the Rye Water River. However, the presence of the Royal Canal, railway line and M4 Motorway interfere with overland flow paths and provide hydraulic constraints on surface water movement.

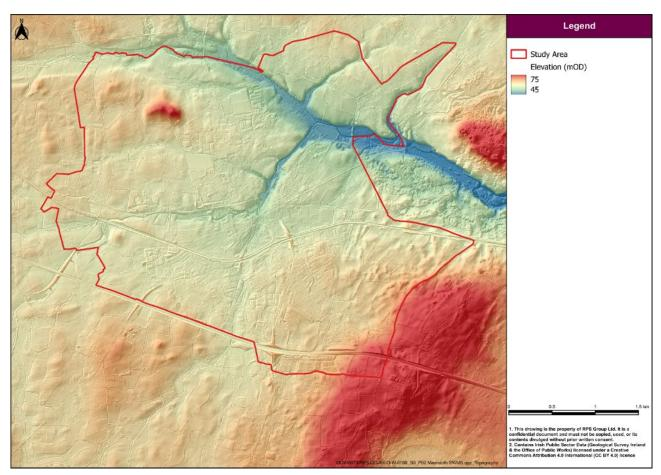


Figure 4-2: Study Area Topography

### 4.4 Soil Hydrology

The central portion of the study area is largely underlain by made ground material. Outside of the existing developed area, there is a defined separation in soil drainage characteristics between the east and west areas of the study area. The west is very-poorly drained material with pockets of poorly drained material, while the eastern portion of study area possesses well drained material as shown in **Figure 4-3**. These eastern areas are typically well draining with some poorly draining soils in the south-east. The mapped soil permeability corresponds well with the observed surface water flooding identified in Section 3.3.

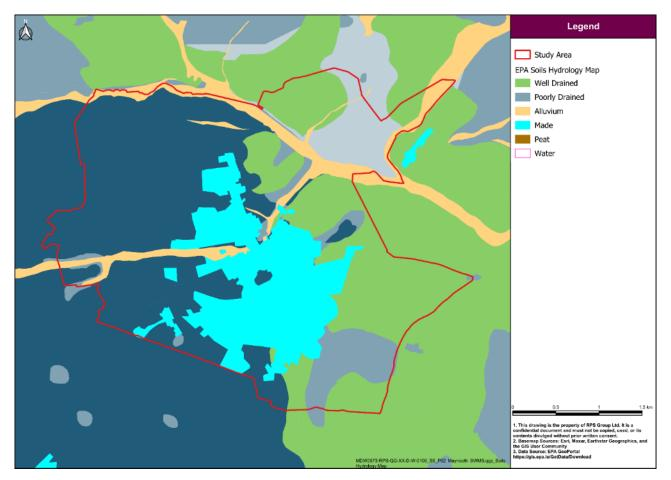


Figure 4-3 Soils Hydrology in the Study Area

# 5 EXISTING DRAINAGE NETWORK

### 5.1 Surface Water Network

Surface water in Maynooth town is collected by a separated surface water drainage network to the foul water drainage network and is outlined in **Figure 5-1** below. The drainage network present in the south of the study area discharges into Meadowbrook Stream and Lyreen River, whilst the drainage network in the north mostly discharges into Maws Stream, Lyreen River, Rye Water River and Mariavilla Stream.

Discussion with Kildare County Council operations and maintenance staff responsible for drainage in Maynooth outlined concern that higher intensity rainfall associated with climate change combined with future developments will place the existing network under stress. It was noted that any recorded issues of flooding from the existing network was attributed to blockage rather than design capacity constraints.



Figure 5-1 Maynooth Surface Water Drainage Network

#### 5.2 Foul Drainage Network

The town of Maynooth has separate foul water drainage network. The foul sewer network runs throughout the town and passes through the R148, R408 and R406. Flow from Maynooth and Kilcock is collected at the Maynooth Transfer Pipeline Station and pumped directly to Leixlip. However, it was identified in Uisce Éireann's Lower Liffey Valley Drainage Area Plan (Atkins, 2022) that certain areas within the catchment were likely to have surface water run-off contributing to the foul sewer network. These areas include Meadowbrook Road, Maynooth University, Maynooth Park, Leinster Street and Moyglare Road as shown in Figure 5-2 and listed in Table 5-1 (see overleaf).

Uisce Éireann's Maynooth Surface Water Separation programme proposes storm water removal works from the foul network in the identified sub-catchments of Maynooth. By proposing storm water separation, this project aims to address existing flooding issues, alleviate system surcharge and to allow for additional foul

network capacity. The importance of this storm water separation project is highlighted by significant developer pressure in the catchment.

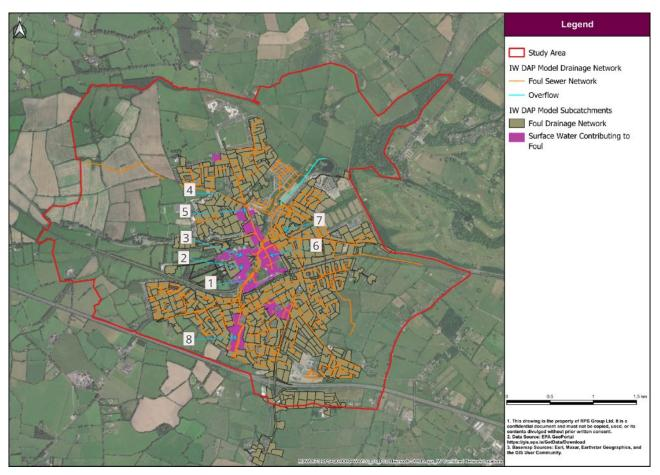


Figure 5-2: Maynooth Foul Sewer Network

#	Location	Comments
1	Parson Lodge	Likely Connected Roofs to Foul System.
2	Maynooth University	Likely Connected Roofs to Foul System.
3	Maynooth University	Likely Connected Roofs to Foul System.
4	Maynooth University	Likely Disconnected Roofs to discharge on the road and collected to storm system.
5	Moyglare Road, Maynooth University	Likely Connected Roofs to Foul System.
6	Leinster Street	Disconnected Roofs, no storm system.
7	Buckley's Lane	Not likely Connected Roofs to Foul System.
8	Meadowbrook Drive	Likely Roofs Discharging to Watercourse nearby. No storm system.

### 5.3 Drainage Summary

Maynooth town has almost completely distinct drainage networks for surface water and foul water drainage. In the southern region of Maynooth, the surface water drainage network, inclusive of the M4 Motorway drainage system, discharges surface water into the local watercourses, namely the Lyreen River and Meadowbrook Stream. The northern part of the town discharges into the Rye Water River and its tributaries.

The foul drainage network is largely separate from stormwater, however Uisce Éireann have identified some sub-catchments within central areas of Maynooth where it appears that some stormwater run-off connections, primarily from roofs are partially providing flow into the foul network. Uisce Éireann is commencing a surface water separation programme to remove these surface water inputs from the foul system to improve capacity and resilience for future growth.

It is important to note, that the Rye Water River forms part of the Arterial Drainage Scheme maintained by the Office of Public Works (OPW) and that the Rye Water Valley / Carton Special Area of Conservation (SAC) is located on the downstream edge of Maynooth, and, as the receiving waterbody for all surface water discharge and foul water overflow, is a key risk receptor potentially sensitive to water quality and treatment of water drainage within Maynooth.

# **6** SIGNIFICANT INFRASTRUCTURE DEVELOPMENTS

# 6.1 DART+ West

On the Maynooth and M3 Parkway Lines, DART+ West will introduce electrified high-capacity trains at increased frequency for all stations between Maynooth/M3 Parkway to Dublin City Centre (40 km corridor). The overall scope of the DART+ West project includes the following key elements of infrastructural work with the study area:

- Electrification and re-signalling of the Maynooth and M3 Parkway line from City Centre to Maynooth (40 km approx.).
- Construction of a new DART depot facility west of Maynooth Station for the maintenance and stabling of trains.

The area surrounding the OBG23 Jackson's bridge is low lying and flow is significantly constrained by the canal culvert. Extreme fluvial events result in considerable flooding in lands south of the canal and subsequent inundation of the rail line. A large portion of the subject area including lands within the footprint of the proposed rail embankment and access road are within Flood Zone A. The post development model shows flood pathways are maintained by the provision of flood conveyance culverts while displaced volumes are accommodated in the compensatory storage areas. The development results in a minor increase in flood levels south of the proposed embankments though these are seen as negligible overall.

The track at this location cannot be raised due to potential conflicts with preserving heritage aspects of Jackson's Bridge. To provide a sufficient level of protection to the Site-Specific Flood Risk Assessment, the development has been moved offline on a raised embankment over the floodplain.

Proposed crossings have been sized as to maintain existing flood levels. Bridges soffits are to maintain a freeboard of >300 mm above the 1% AEP (+ climate change) flood level while the minimum rail level will maintain a freeboard of >500 mm above the 0.1% AEP (+ climate change) events. A schematic showing proposed measures is presented in Figure 6-1.

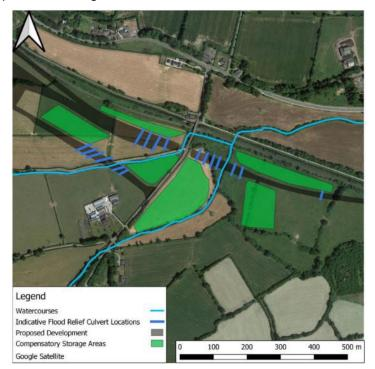


Figure 6-1 Proposed Compensatory Storage Area - Jacksons Bridge<sup>1</sup>

<sup>&</sup>lt;sup>1</sup> DART+ West Site Specific Flood Risk Assessment (July 2022), https://www.dartplus.ie/S3mvc/media/DART-West-Railway-Order/7%20Site%20Specific%20Flood%20Risk%20Assessment/Site-Specific-Flood-Risk-Assessment.pdf

# 6.2 Maynooth Eastern Ring Road

The future development of the Maynooth Eastern Ring Road (MERR) is proposed in the Railpark townland to the east of present built-up area of Maynooth, with an alignment as shown in Figure 6-2. The proposed development will comprise approximately 1.55 km of ring road linking the R148 Leixlip Road and the R405 Celbridge Road, and a new bridge crossing of the Royal Canal and Dublin/Sligo railway line. Additional aspects of the proposed development include pedestrian and cycle facilities and the provision of property accesses.

The road alignment is located within Flood Zone C with a low risk of flooding. The drainage network for the proposed development will incorporate Sustainable Drainage Systems (SuDS) for the purpose of managing surface water in terms of both flow and quality.

The proposed development has received Part 8 planning approval including the necessary land acquisition (CPO). The Part 8 application planning report states:

'Surface water from the project will be directed to the existing drainage network and will pass through attenuation tanks and a hydrocarbon interceptor prior to reaching the existing surface water drainage network and eventually the Rye Water. This will prevent impacts on water quality, both in terms of sedimentation, pollutants and the sudden increase inflows following a rainfall event, as a result of the project.' 'Once the road construction is complete, it is proposed to collect road drainage and discharge it to existing surface water sewers in the vicinity of Maynooth town; infiltration to groundwater is not proposed. There will therefore be no effect on soils, geology or groundwater quality during the operational phase of the proposed development.'



Figure 6-2 Maynooth Eastern Ring Road (MERR) Alignment<sup>2</sup>

<sup>&</sup>lt;sup>2</sup> Figure 3.1 Appendix F – Flood Risk Assessment, Maynooth Eastern Ring Road – Part VIII Planning Report, KCC 2019.

# 7 SURFACE WATER MANAGEMENT PROPOSALS

#### 7.1 Catchment Delineation Review

The steps outlined below were followed to review and update the catchments:

- 1. The best available digital terrain model (DTM) of the study area was procured.
- 2. The catchment delineation was performed in the GIS software package QGIS manually using the DTM, terrain profile and aerial photography.
- 3. These catchments were reviewed against the prevailing surface water drainage network and constraints affecting the natural drainage of the study area such as Royal Canal, M4 Motorway and Dublin-Sligo railway line traversing the study area.
- 4. Following the review, corrections were made to the developed catchment.

Maps were produced for all developed catchments for the Maynooth SWMS (refer to Figure 7-1 for the overview of developed catchments) and measures suggested for the delineated catchments are described in further sections of this report.

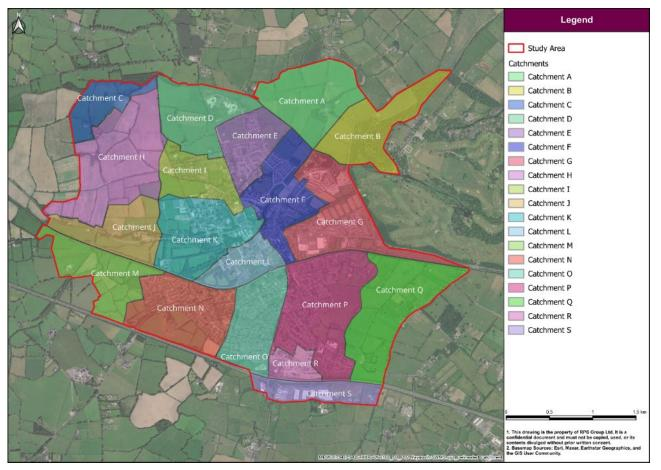


Figure 7-1 Overview of Delineated Catchment for Maynooth SURFACE Water Management Strategy

## 7.2 Catchment A and B

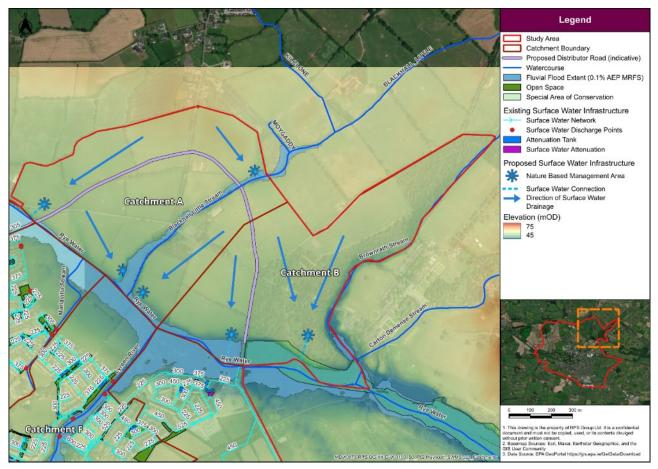


Figure 7-2: Catchment A and B Assessment

#### 7.2.1 Development Zoning

North of the Rye Water River the lands within the Maynooth Environs are located within the functional area of Meath County Council and are subject to the Meath County Development Plan 2021-2027. These lands are zoned for a mixture of New Residential, Tourism, Strategic Employment, Community Infrastructure and High Amenity land uses.

Rye Water River on the boundary of catchment B is the part of Rye Water / Carton Valley Special Area of Conservation (SAC).

#### 7.2.2 Proposed Drainage Strategy

- Blackhall Little Stream passes through the catchment A and divides the catchment into two parts, while the eastern boundary of catchment B is roughly defined by the Brownrath Stream that joins Rye Water River.
- A housing estate development project has been proposed in the south of the catchment A. A subcatchment was established with an approximate area of 40 ha. to collect surface water to be dealt with by a potential nature-based solution (NBS) identified in the southeast corner of catchment A to attenuate the surface water before it gets discharged into the river with controlled rate. Since the soil in the catchment is well-drained, NBS could be a bioretention pond.
- Catchment B is noted for significant development area of Strategic Employment. Therefore, an NBS is proposed in the catchment to attenuate the surface water as any development in the catchment will be subject to environmental constraints of the Special Area of Conservation (SAC).

### 7.3 Catchment C

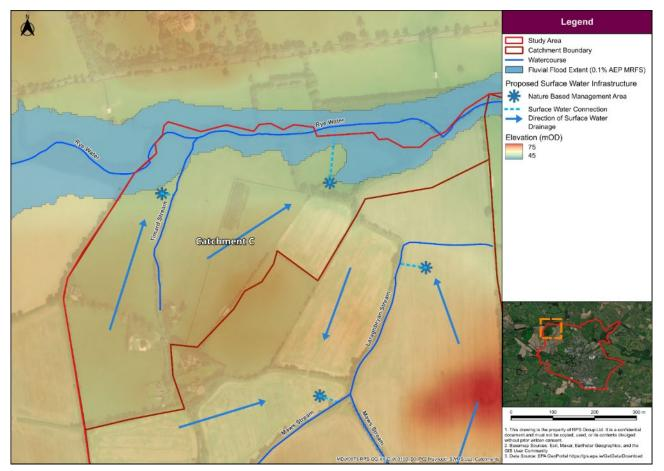


Figure 7-3: Catchment C Assessment

#### 7.3.1 Development Zoning

Catchment C is situated in the northwest extent of the town. The area is agricultural in nature and is currently unzoned zoned.

#### 7.3.2 Proposed Drainage Strategy

The soil in the catchment is poorly drained hence infiltration is unlikely to be a viable option.

A surface-based attenuation nature-based solution (NBS) should be included in plans for the future development of the lands prior to discharge of any future surface drainage network into the Rye Water River.

### 7.4 Catchment D and E

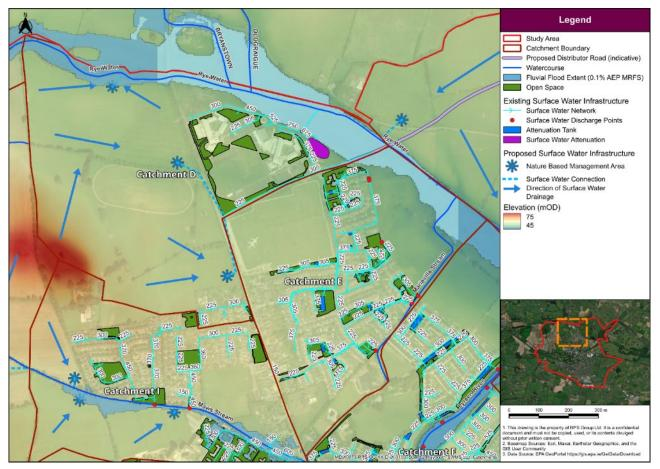


Figure 7-4: Catchment D and E Assessment

#### 7.4.1 Development Zoning

Catchment D and Catchment E consists of mix of land use zonings under 2013-2019 located in the northern area of the Maynooth Local Area Plan 2013-2019. Both catchments discharge into the Rye Water River

Catchment D is currently zoned:

- I Agricultural land
- E Maynooth Education Campus (MEC)
- F Land on the bank of Rye Water River

The zoned sites for Catchment E are:

- F Maynooth GAA training grounds
- B Existing residential areas
- I Agricultural land beside existing residences
- F Land between agricultural land and Rye Water River
- C New residential estates

#### 7.4.2 Proposed Drainage Strategy

- A potential nature-based solution (NBS) is identified in the north sub-catchment (see Figure 7-4) of catchment D to attenuate the surface water for approximately 10.4 ha. of land before it gets discharged into the river with controlled rate. Another Sub-catchment with area of around 10.2 ha. is proposed with NBS in the centre of the catchment just beside GAA training grounds which then drains the collected surface water to the existing surface water drainage network in front of the Maynooth Community College on Moyglare Hall estate road through a proposed Surface Water (SW) network extension.
- The Maynooth Post Primary school and Maynooth Community College are both well-connected to the SW Network which drains into surface water attenuation pond before ultimately draining to the Rye Water River through an open drain.
- Catchment E is mostly a residential in nature and is connected to the SW Network. The residential estate has underground attenuation storage distributed throughout the developed area, likely constructed to GDSDS requirements.
- Any future development within Catchment E should ensure inclusion of SuDS measures in accordance with the requirements of the Joint Plan.
- Surface water discharge by infiltration is potentially viable within Catchment E with most of the region containing well-drained soils.

#### 7.5 Catchment F and G

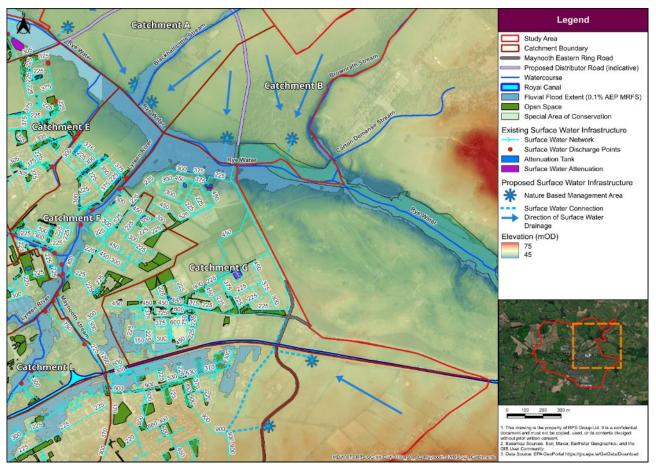


Figure 7-5: Catchment F and G Assessment

#### 7.5.1 Development Zoning

Catchment F in the Maynooth LAP consists of following zones:

- C Mariavilla, Lyreen Park and Lyreen Lodge residential estates
- A1 Commercial businesses in the town centre
- F Land on the banks of Rye Water River and Lyreen River
- I Agricultural land either side of Mariavilla residential estate
- S Carton Avenue / The Lime Walk

The zoned sites for Catchment G are:

- A2 Commercial areas such as Carton Retail Park and Tesco
- B Existing residential areas on Leinster Park Road and Dublin Road
- E Commercial and educational lands
- H2 Car park and undeveloped industrial lands on Dublin Road
- F Open Space between Carton Wood residential estate and R157 regional road
- I Agricultural land Between Maynooth SWMS boundary and Royal Canal
- C New residential estate on Dublin Road
- S Carton Avenue / The Lime Walk

#### 7.5.2 Proposed Drainage Strategy

- In Catchment F, recently developed housing estates incorporate a well-structured surface water (SW) drainage network discharging into the Lyreen River. Residential properties in this catchment are outfitted with attenuation storage.
- Preservation of agricultural land and open spaces on both sides of the Mariavilla residential estate in Catchment F is recommended. These areas should be safeguarded against future urban development projects and maintained as multi-purpose spaces to fulfil the requirements of surface water drainage. The soil in this area is well-drained and are considered to provide opportunities to discharge water through infiltration.
- Within Catchment G, housing estates feature a comprehensive surface water drainage network that discharges runoff into the Rye Water River. Residential properties within this catchment are equipped with attenuation storage.
- It is recommended to monitor the quality of discharged surface water from the catchment because the outfall point of SW drainage network is close to the Rye Water River SAC.
- Consideration should be given to utilise public open green space as multi-purpose spaces to include surface water attenuation to help improve the resilience of the system and maintain capacity under likely climate change scenarios.

#### 7.6 Catchment H and I

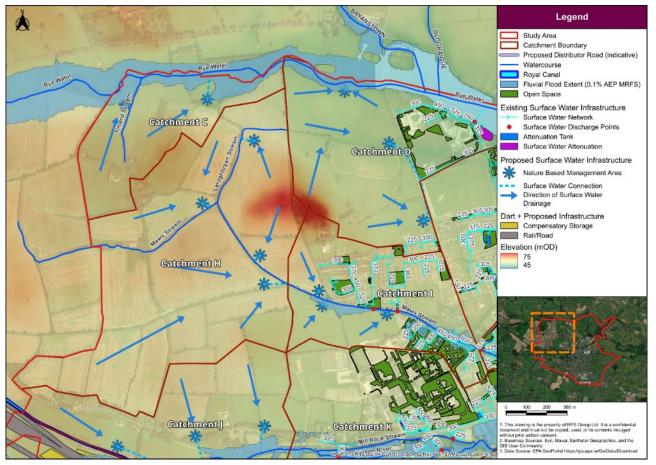


Figure 7-6: Catchment H and I Assessment

#### 7.6.1 Development Zoning

Catchment H is situated in the west of the study area while Catchment I is located to the north of the town centre. Both the catchments drain their surface water into Maws Stream

Under the Maynooth Local Area Plan 2013-2019 Catchment H is zoned for the following land uses:

- I Agricultural lands
- P Research and technology lands

The zoned sites for Catchment I are:

- B Existing residential areas
- E Student accommodation (part of Maynooth University)
- F Open Space within existing residential areas
- P Research and Technology lands
- I Agricultural land to the north of existing residential estate on Moyglare Road

#### 7.6.2 Proposed Drainage Strategy

- Catchment H mostly comprises agricultural land, but the northwest part of the catchment is zoned for research and educational uses. It is considered that a sub-catchment (29.8 ha.) is established here to provide potential nature-based solutions (NBS) based on the natural drainage slope of the surface water that will connect into Maws Stream. The surface path from the north of the Maws Stream is sloped towards the stream within the catchment and therefore the aim should be to drain the attenuated surface water into the stream.
- In Catchment I, one catchment with area 4.48 ha. and other with area 3.4 ha. are proposed with potential locations for the NBS within the grounds of the North Campus of Maynooth University to attenuate the surface water which then discharges into the Maws Stream. The locations of NBS were tested for the low probability MRFS Fluvial Flood Extent and are out of the flood plain. It is recommended that open spaces within the existing residential area should be preserved and provided with surface water storage functionality.

#### 7.7 Catchment J and M

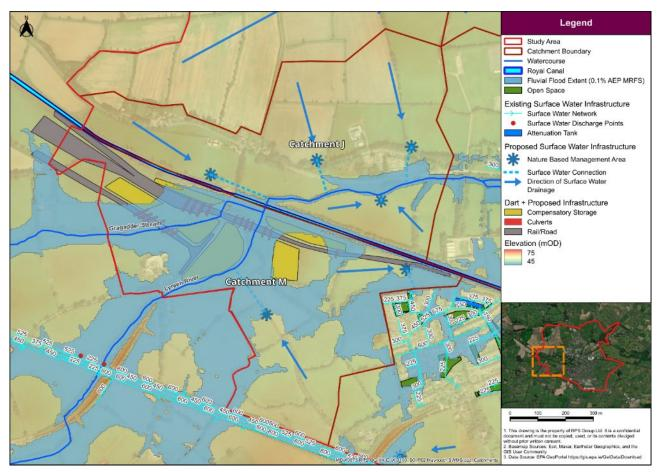


Figure 7-7: Catchment J and M Assessment

#### 7.7.1 Development Zoning

The catchment J in the Maynooth SWMS consist of following zones under the Maynooth and Environs Local Area Plan 2013-2019:

- I Agricultural land between the Kilcock Road and the Royal Canal
- E Laraghbryan Cemetery and Maynooth University
- P Research and Technology lands to the north of Laraghbryan Cemetery

The zoned sites for Catchment M are:

• I – Agricultural land beside existing residential estate in Newtown

The west part of the Catchment M is outside 2013-2019 Local Area Plan boundary and is currently. However, it is the location of the proposed DART+ West infrastructure. It is noted that much of Catchment M is prone to flood risk with restricted development opportunity.

#### 7.7.2 Proposed Drainage Strategy

- Catchment J maintains a mix of land use zonings under the Maynooth Local Areas Plan 2013-2019 located in the western part of study area. The surface water from the catchment is discharged into the Lyreen River. Potential locations of nature-based solutions (NBS) that are suggested are based on the natural sloping topography of the area.
- Catchment M includes some potential for further development. Two locations may be possible to include nature-based attenuation. The first potential NBS will intend to attenuate the surface water from the subcatchment (17 ha. in area) and discharge it into the Lyreen River. The second NBS is situated in the northeast corner forming an 8 ha. sub-catchment to attenuate the Surface Water (SW) from the north part of the catchment which is then connected to the SW drainage network that is established in the nearby residential housing estate.
- Infiltration is unlikely to be a viable option in either catchment due to the soils identified to be poorly draining.

# 7.8 Catchment K and L

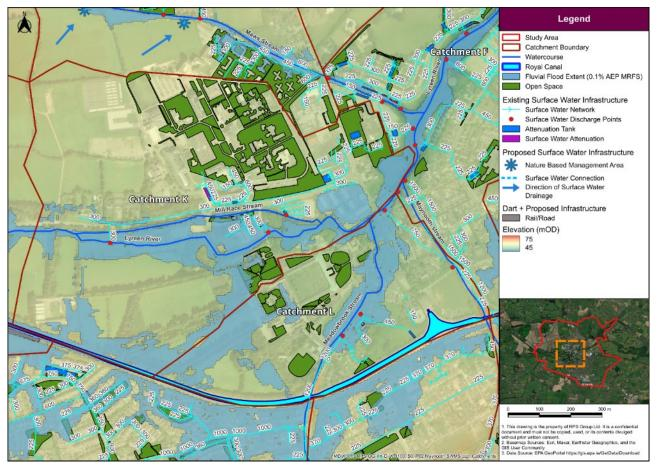


Figure 7-8: Catchment K and L Assessment

#### 7.8.1 Development Zoning

Catchment K in the study is zoned under the Maynooth Local Area Plan 2013-2019, as follows:

- E St Patrick's College and Maynooth University
- A1 Town centre uses

The zoned sites for Catchment L are:

- E St. Patrick's College
- A1 Town Centre uses
- B Existing residential areas on Parson Street
- F Harbour Field Park

#### 7.8.2 Proposed Drainage Strategy

- Catchment K and L are in the centre of the study area and discharging their surface water (SW) into the watercourses running through the catchment. Catchment K mainly discharges its SW drainage into the Lyreen River while Catchment L discharges into Meadowbrook Stream.
- Both catchments mostly consist of grounds of educational establishments. Catchment K has a history of flood events within the grounds of St Patrick's College.
- Both catchments are considered to be significantly affected by fluvial flooding.
- Consideration should be given to utilising public open green space as multi-purpose spaces to include surface water attenuation to help improve the resilience of the system and maintain capacity under likely climate change scenarios.

## 7.9 Catchment N, O and R

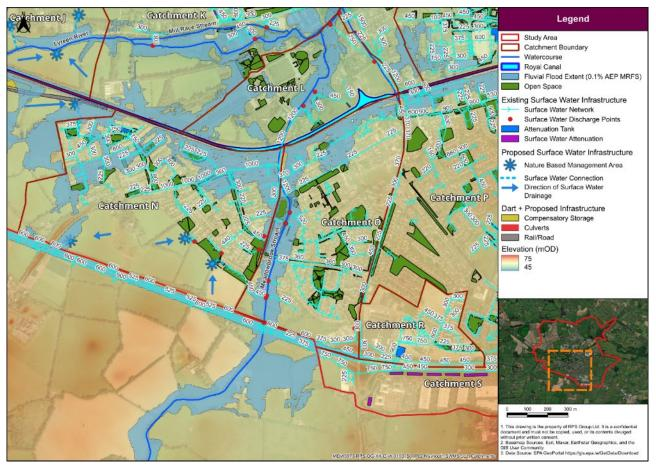


Figure 7-9: Catchment N, O and R Assessment

#### 7.9.1 Development Zoning

Catchment N in the study area is zoned under the Maynooth Local Area Plan 2013-2019 for the following uses:

- C New residential estates in Newtown
- B Existing residential areas
- F Open spaces located within residential estates
- I Agricultural land just north of the M4 Motorway

The zoned sites for Catchment O are:

- B Existing residential areas
- F Open spaces prevailing in the residential estates
- I Agricultural Land just north of the M4 motorway

The zoned sites for Catchment R are:

- T Barton's Transport Service and Lidl
- C New residential development on Mullen Park Road
- F Open space around the residential development

#### 7.9.2 Proposed Drainage Strategy

- Catchment N, O and R mostly comprising of existing residential areas with a connected surface water drainage network. The surface water (SW) drainage network discharges either into the Meadowbrook Stream or runs to the north of the catchment crossing railway line and Royal Canal to discharge into the Lyreen River.
- The southern part of Catchment N is zoned as agricultural land under the Maynooth Local Area Plan 2013-2019. Three potential nature-based solutions (NBS) locations in three sub-catchment were identified one at a low point within the southwest corner side of the catchment N (sub-catchment area 7.14 ha.), and other two at low points at the southern edge of the residential area (sub-catchment area of 7.3 ha. and 5.6 ha.). It is proposed that NBS in the southwest corner is then connected to the drainage network on the M4 Motorway to discharge attenuated surface water while the other two NBS could be connected to nearby SW drainage network to discharge collected surface water.
- Consideration should also be given to utilise public open space as multi-purpose spaces to include surface water attenuation to help improve the resilience of the system and maintain capacity under likely climate change scenarios.

### 7.10 Catchment P and Q

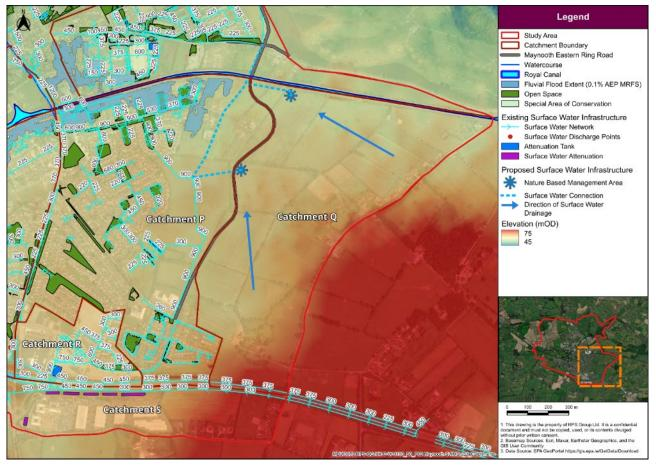


Figure 7-10: Catchment P and Q Assessment

#### 7.10.1 Development Zoning

Catchment P in the study area is zoned under the Maynooth Local Area Plan 2013-2019 for the following uses:

- B Existing residential areas in Greenfield, Old Railpark and Griffin Rath
- E Maynooth Educate Together National School
- F Open Spaces within existing residential areas
- C New residential areas within Railpark, Parklands and Griffin Rath
- N Greenfield Shopping Centre (Neighbourhood Centre)

The zoned sites for Catchment Q are:

- I Agricultural land
- C New Residential lands

#### 7.10.2 Proposed Drainage Strategy

- Catchment P and Q are located south of the Royal Canal and comprise a mix of land use zones. The Maynooth Eastern Ring Road (MERR) is planned in catchment P and mostly serves as the boundary between catchment P and Q.
- Catchment P is mostly residential. The available agricultural land that is illustrated in Figure 7-10 in the catchment is zoned for new residential uses under the Maynooth Local Area Plan 2013-2019. The surface water (SW) from the catchment is collected by SW drainage network. A proposed extension of the SW pipe in the Railpark area aims to divert surface water discharge away from the centre of the town by directing it towards the Rye Water River situated in the north of the study area. It is considered that this would help improve capacity of the existing urban drainage network whilst also increasing resilience in the system for future climate conditions.
- It is recommended that any new development proposed in the area should incorporate a nature-based solution (NBS) plan based on landscape design than connect into the proposed surface water extension pipe.
- A potential NBS location is identified in Catchment Q in two sub-catchments (refer Figure 7-10). The outlet for these proposed NBS locations is connected to proposed sewer extension pipe in Catchment P. The soil in Catchment Q is well-drained, accordingly, it is suggested that these proposed NBS locations can potentially drain attenuated water through infiltration by developing them as bioretention area or infiltration basin or similar.

### 7.11 Catchment S

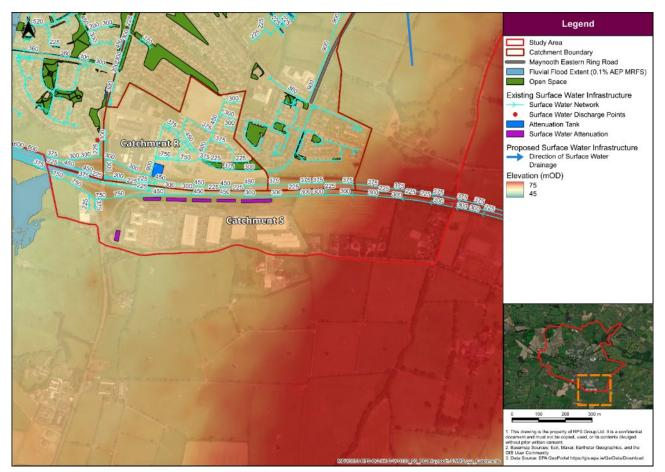


Figure 7-11: Catchment S Assessment

#### 7.11.1 Development Zoning

Catchment S in the Maynooth LAP consists of following zones according to LAP 2013-2019:

• H2 – Maynooth Business Campus

#### 7.11.2 Proposed Drainage Strategy

- Catchment S is catchment considered to the south of the M4 Motorway. It features mainly industry and warehouses. The surface water (SW) drainage network collects the surface water from the industrial area and attenuates run-off through a collection of surface water network ponds. Controlled discharges are released into the drainage network which then finally discharges into Meadowbrook Stream.
- Future development within the catchment could consider continuing the use of surface water attenuation ponds and nature-based solutions (NBS) as appropriate.

# 8 CONCLUSIONS

#### 8.1 Conclusions

- Data was collected by desktop assessment and provided by Kildare County Council. Information was collected on surface water management for various permitted developments which are now either completed or under construction.
- The data gathered includes information on the surface water drainage infrastructure within the study area. It is noted that some data gaps remain due to unavailable records at the time of writing.
- A separate sewer system serves the agglomeration within the study area conveying the surface water of the town to various watercourses.
- The natural catchment drainage paths have been altered by urbanisation, construction of the the Royal Canal, the railway line and the M4 Motorway.
- Fluvial flooding from Lyreen River and Meadowbrook Stream is an ongoing concern within the study area.
- This report explores options for sustainably managing surface water in future developments within the study area. A hierarchical approach to managing surface water in discrete sub-catchments is proposed with areas reserved for the implementation of nature-based solutions.
- The development of nature-based solutions (NBS) in delineated catchment is encouraged, with surfacebased conveyances such as swales, rain gardens and open low flow channels utilised to mimic natural drainage processes as closely as possible. The exact locations and discharge routes of proposed NBS are flexible and will be subject to the design and landscaping proposals for each development. Similarly, the routes of the proposed extensions to the surface water network is flexible and will depend on local design considerations.

#### 8.2 **Recommendations**

- Reserve areas for the proposed NBMA and open spaces within the study area, including overland flow paths.
- Pursue opportunities within the Railpark area (Catchment Q) to divert the surface water drainage away from the town centre by developing a surface water (SW) drainage network which discharges into the Rye Water River downstream of Maynooth.
- Identify opportunities to integrate surface water management objectives with other local authority-led development projects in the area. For example,
  - Planned Maynooth Eastern Ring Road (MERR) should have an integrated plan for implementation of SuDS for surface water drainage.
  - The Green and Blue Infrastructure Strategy, Biodiversity Action Plan and other relevant strategic assessments should take account of the nature-based solutions (NBS) proposed for managing surface water.
- Require developers to provide an audited SuDS Strategy alongside the submission of any planning application. This should take account of any subsequent surface water plans for Maynooth and any recommendations from this report adopted into the Maynooth and Environs Joint Local Area Plan.
- Make provision for maintenance of nature-based surface water management solutions by Kildare Council and Meath County Council operations staff.
- Complete a capacity assessment if increasing discharges to existing surface water infrastructure.
- Conduct an integrated surface water modelling study to represent all potential surface water flooding and connections with the surface water and foul water drainage networks to support the aims of this strategy through quantification of pipe network capacities and to demonstrate practical implementation of the strategy. Inter-agency collaboration with Uisce Éireann is recommended to incorporate the aims and objectives of the Surface Water Separation Project.